A Closer Look at Poppleton's Map of Baltimore

Thirty-Seven Vignettes of a City's Self-Image

Figures 4-14: Building Vignettes (top row), from Plan of the City of Baltimore...

FIGURE 4: **A* - Museum**




FIGURE 7: **D* - Court House**




FIGURE 8: E* - Union Bank

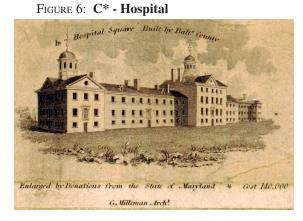


FIGURE 9: F* - Custom House, Exchange, &c.



FIGURE 10: G* - Com. & Farm. Bank




FIGURE 11: H* - Univ. of Maryland




FIGURE 12: I* - Alms House



FIGURE 13: K* - Masonic Hall

Maryland . Began

J. Small Arch!



